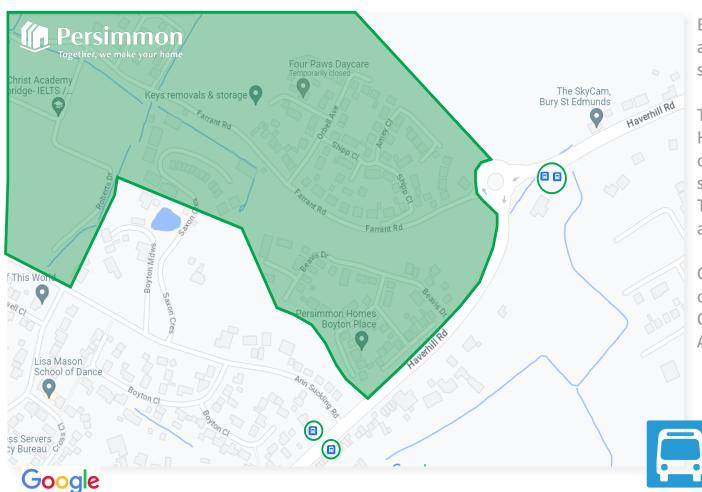
Boyton Place Bus Guide



Boyton Place is ideally located for bus access and is surrounded by a variety of bus stops serving different routes.

The nearest bus stops are located on Haverhill Road (A143) which are to the right or left when exiting Boyton Place, these stops serve routes 14, 15 and X13. There are further bus stops in Haverhill all serving a variety of routes.

On the following pages you will find information on routes to locations such as Bury St Edmunds, Great Wratting, Cambridge, Addenbrooke's Hospital and Linton.

When looking at Google Maps, zoom into an area and this icon will appear showing you where bus stops are located. If you click on this icon, a list of the routes serving that bus stop will come up.



Route 14/14A/15A (Stephensons of Essex) Haverhill - Kedington - Chedburgh - Bury St Edmunds

14, 14B, 15 & 15A														Haverhill - Bury St Edmun Monday to Friday			
Service No	15	14	14B	15A	15	15	14	15	15	15	15	14	15	14	15		
			1														
		NSCH	SCH	SCH	NSCH						NSCH	SCH	NSCH	SCH			
Haverhill, Chimswell Way				720													
Haverhill, Duddery Hill				730													
Haverhill, Bus Station	635	715	715	738	815	915	1015		1215	1315	1415	1455	1515	1545	1715		
Haverhill, Hamlet Road				740													
Haverhill, Kestrel Road	640	720	720	746	820	920	1020		1220	1320	1420		1520		1720		
Haverhill, Julian Close	643	723	723		823	923	1023		1223	1323	1423		1523		1723		
Haverhill, Samuel Ward Academy												1500		1550			
ittle Wratting, The Fox				754								1503		1553			
Kedington, Barnardiston Arms	650	730	730		830	930	1030		1230	1330	1430	1506	1530	1600	1730		
Booking Green, The Plough Inn			734														
Hunden, Farmerie Road			740														
Great Wratting, Blunts Corner	655	735		756	835	935	1035		1235	1335	1435	1511	1535	1605	1735		
Stradishall, Highpoint	700	740		801	840	940	1040		1240	1340	1440	1518	1540	1610	1740		
Wickhambrook, Thorns Close		746	752				1046					1524		1616			
Clopton Green, Hill Cottages	705	752		806	845	945	1052		1245	1345	1445	1530	1545	1622	1745		
Depden, Church End	708	755		809	848	948	1055		1248	1348	1448	1533	1548	1625	1748		
Chedburgh, Bus Shelter	709	756	805		849	949	1056	1149	1249	1349	1449	1534	1549	1626	1749		
Hargrave, The Green			800														
Broad Green, Greyhound	712	759	803		852	952	1059	1152	1252	1352	1452	1537	1552	1629	1752		
Chevington, Brookes Corner	715	802	806	813	855	955	1102	1155	1255	1355	1455	1540	1555	1632	1755		
Horringer, Meadow Drive	720	807	811	817	900	1000	1107	1200	1300	1400	1500	1545	1600	1637	1800		
Horringer Court, Middle School			822														
Bury St Edmunds, Arc Shopping	727	814	835	827	907	1007	1114	1207	1307	1407	1507	1552	1607	1644	1807		
Centre																	
Bury St Edmunds, Bus Station	728	815			908	1008	1115	1208	1308	1408	1508	1553	1608	1645	1808		
Bury St Edmunds, St Benedicts Catholic School			841	835										Source: Stephensonsofessex.com			
Bury St Edmunds, West Suffolk College			846	840													

This route is operated by Stephensons of Essex, the route begins at Haverhill and ends at Bury St Edmunds. The buses run approximately every hour Monday to Friday and every two hours on Saturdays. There is no service on Sundays and Bank Holidays.

Find up to date timetables at **stephonsonsessex.com**.



On the last page you will find a guide to reading bus timetables!

Route 13, X13 (Stagecoach) Haverhill - Linton - Cambridge

Haverhill - Linton - Cambrid	ge									13/X13
	Monday t	o Friday (Except	Bank Holidays)							Saturday
	Service 13 13		X13 13 X13			13	13 X13 13	13 13	13	13 13 13 13 13 13
	Operator SC SC	SC SC SC			SC	SC	SC SC SC	SC SC	SC	SC SC SC SC SC
Kedington, Risbridge Drive (E)			- 0640 -		-	-			-	
Haverhill, Ann Suckling Road (adj)	0455 0525	0545 0600 061	-	0715 - 0800 th		30 (y 1730 1800 ther		until 2200 0445 0545 0645 0745 0830
Little Wratting, The Fox (SW-bound)			- 0645 -		at		- 30	1801 at	01	2201
Haverhill, Jaywick Road (opp)		3 0549 0604 061		0719 - 0804 th		34		s. 1734 1804 these		2204 0449 0549 0649 0749 0834
Haverhill, Malin Close (opp)		3 0554 0609 062		0724 - 0810 m		40	1540 - 1610	1740 1808 mins		2208 0455 0555 0655 0755 0840
Haverhill, Samuel Ward School (opp)		3 0600 0615 063		0730 - 0816 p		46	1546 - 1616	1746 1812 past		2212 0501 0601 0701 0801 0846
Haverhill, Bus Station (Stand 1)		3 0610 0625 064				56	1556 - 1626	1756 1816 each	n 16	2216 0511 0611 0711 0811 0856
Haverhill, Bus Station (Stand 1)	dep 0518 0548	3 0615 0630 064	5 0700 0715 0730	0 0745 0800 0831 h	our 31	01	1601 1610 1631	1801 1819 hou	r 19	2219 0516 0616 0716 0816 0901
Haverhill, Mill Hill (opp)								1824	24	2224
Haverhill, Sainsburys (adj)	0528 0558	3 0628 0643 065	8 0713 0728 0743	3 0758 0813 0844	44	14	1614 1623 1644	1814 1836	36	2236 0529 0629 0729 0829 0914
Horseheath, Cricket Ground (o/s)	0534 0604	0634 0649 070	4 0734	0804 0850	50	20	1620 1650	1820 1842	42	2242 0535 0635 0735 0835 0920
Linton, Hillway (opp)	0544 0614	0644 0659 071	4 0744	0814 0900	00	30	1630 1700	1830 1852	52	2252 0545 0645 0745 0845 0930
Linton, High Street (opp)	0544 0614	0644 0659 071	4 0728 0744 0758	8 0814 0828 0900	00	30	1630 1638 1700	1830 1852	52	2252 0545 0645 0745 0845 0930
Great Abington, Linton Road (opp)	0553 0623	0653 0708 072	3 0753	0823 0909	09	39	1639 1709	1839 1901	01	2301 0554 0654 0754 0854 0939
Cambridge, Addenbrooke's Hospital (Bay A)	0608 0638	0708 0723 073	8 0748 0808 0818	8 0838 0848 0924	24	54	1654 1658 1724	1854 1916	16	2316 0609 0709 0809 0909 0954
Cambridge, Railway Station (Stop 8)	0616 0646	6								0617 0717
Cambridge, Drummer St Bus Station (Bay 6)	0628 0658	0738 0753 080	8 0818 0838 0848	8 0908 0918 0939	39	09	1709 1728 1739	1909 1931	31	2331 0629 0729 0824 0924 1009
	Saturday									
			40 40							
	Service 13	13 13	13 13	13 13			13	13	13	
	Operator SC	SC SC	SC SC	SC SC			SC		SC	
Haverhill, Ann Suckling Road (adj)	0900 then	00 30 unt	il 1730 1800 then						2200	
Little Wratting, The Fox (SW-bound)	at		1801 at	01 2201			070		2201	
Haverhill, Jaywick Road (opp)	0904 these		1734 1804 these					4 these 04	2204	
Haverhill, Malin Close (opp)	0910 mins		1740 1808 mins					8 mins 08	2208	
Haverhill, Samuel Ward School (opp)	0916 past		1746 1812 past				071	2 past 12	2212	
Haverhill, Bus Station (Stand 1)	arr 0926 each		1756 1816 each				071	6 each 16	2216	
Haverhill, Bus Station (Stand 1)	dep 0931 hour	31 01	1801 1819 hou					9 hour 19	2219	
Haverhill, Mill Hill (opp)			1824	24 2224			072	4 24	2224	
Haverhill, Sainsburys (adj)	0944	44 14	1814 1836	36 2236			073		2236	
Horseheath, Cricket Ground (o/s)	0950	50 20	1820 1842	42 2242			074		2242	
Linton, Hillway (opp)	1000	00 30	1830 1852	52 2252			075	2 52	2252	
Linton, High Street (opp)	1000	00 30	1830 1852	52 2252			075	2 52	2252	
Great Abington, Linton Road (opp)	1009	09 39	1839 1901	01 2301			080	1 01	2301	
Cambridge, Addenbrooke's Hospital (Bay A)	1024	24 54	1854 1916	16 2316			081	6 16	2316	
Cambridge, Drummer St Bus Station (Bay 6)	1039	39 09	1909 1931	31 2331			083	1 31	2331	

Bus route 13 & X13 is operated by Stagecoach Gold, the route travels between Cambridge and Haverhill. The buses run approximately every thirty minutes Mondays to Saturdays and every hour on Sundays and Bank Holidays.

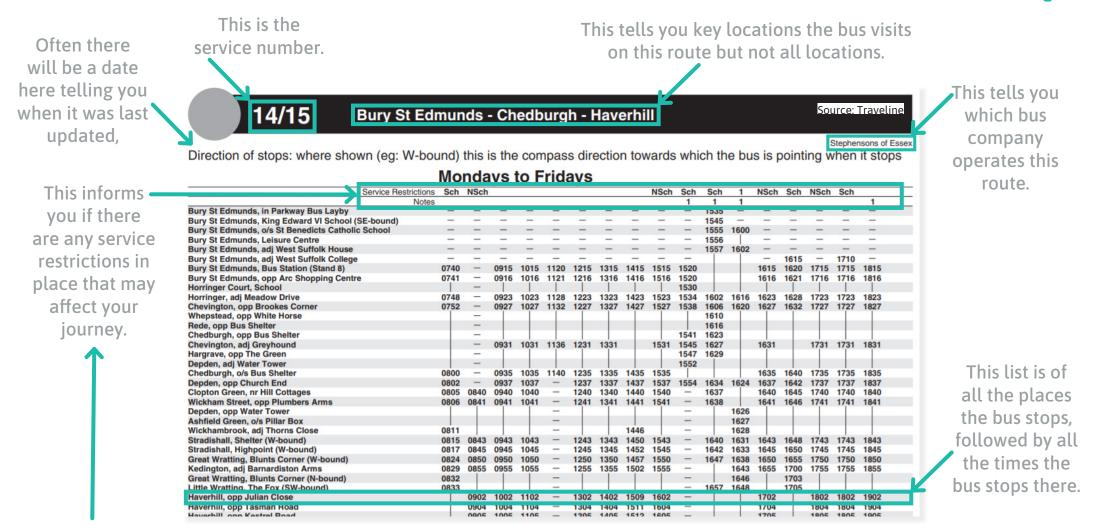
Find up to date timetables at **suffolkonboard.com**.



On the last page you will find a guide to reading bus timetables!

Source: Suffolkonboard

How to read bus timetables - At the bus stop




The abbreviated service restrictions meanings will be explained at the bottom of every timetable. NSch means not school days, this means that all the times listed under that service restriction will not run unless it's out of term time. Sch means the times listed under this service restriction will only occur in term time.



How to read bus timetables - Online

Bus timetables are often easier to read online and are likely to be more up to date than those posted at bus stops. If you know the service number and bus company, simply type this into Google to find the company's online timetable e.g. 'bus X13 Stagecoach'. If you do not know the service number or bus company but know somewhere you would like to travel to you can also use Google by typing in for example 'bus Haverhill to Cambridge' and this will list routes that Google has calculated for you as well as webpages offering a bus service that matches your criteria.



If you visit the Stagecoach website and go to Route X13 then you would see something similar to the table to the left, in this case it is pretty similar to the timetables you would see at the bus stop. There will be two tables, one after the other which show the different directions of travel. The table lists all of the places the bus stops in the first column and in the following columns it lists the times the bus will stop there.

From the table you can see that on weekdays, travelling from Haverhill to Cambridge there are buses every half an hour. A bus reaches Haverhill at 0705 which would then arrive in Cambridge at 0816.

If you require any further information on buses or timetables from Boyton Place then please get in touch:



BoytonPlace@SmarterTravel.uk.com

